
Abstract Number: 282

Using the InfraBlue22 Lens for NDVI Field Measurements


Rosa Bevington* and Kurt D. Nolte University of Arizona, Yuma County Cooperative Extension

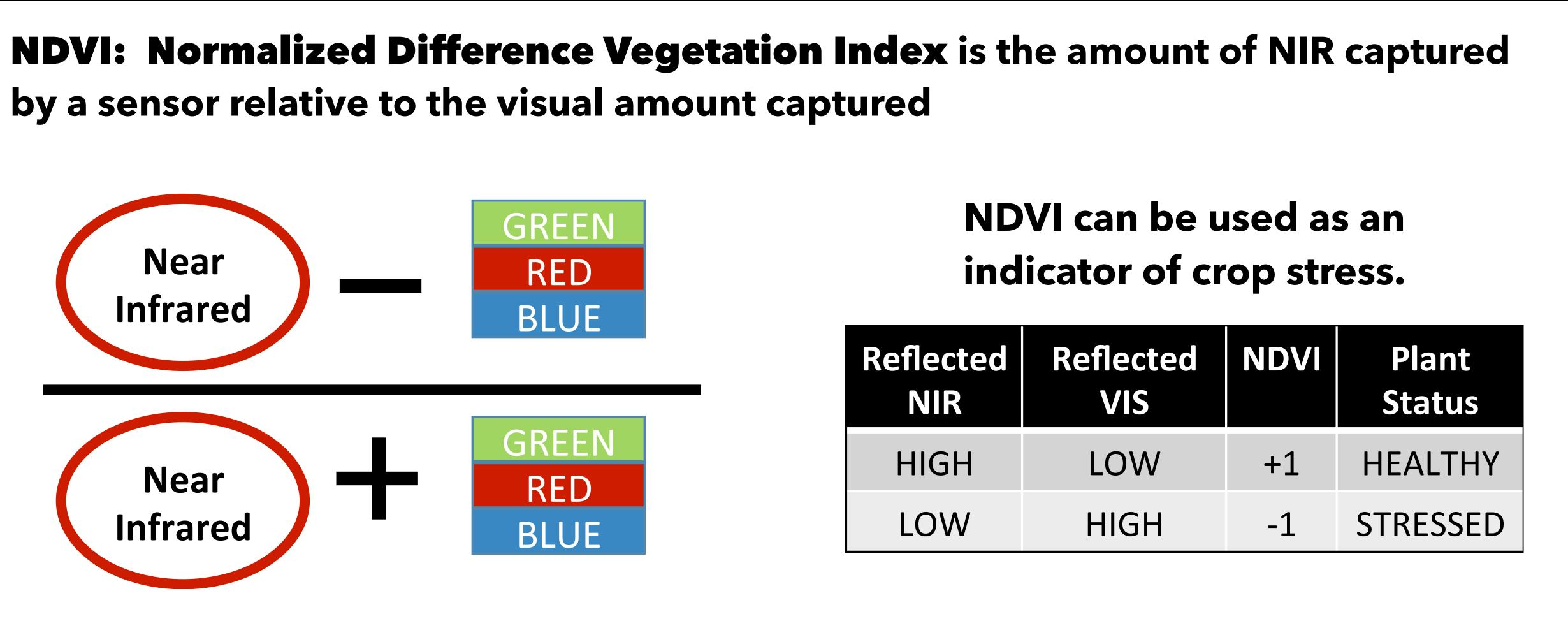
Abstract:

NDVI - Normalized Difference Vegetation Index is a numerical indicator which uses the visible and near-infrared bands of the electromagnetic spectrum to assess plant health. Healthy plants tend to reflect larger levels of the NIR spectrum than non-healthy plants. The GoPro modified camera (InfraBlu22) captures NIR, Green and Blue spectra, and has been used in NDVI indexing in some precision agriculture applications. As these small action cameras can also be used in UAV platforms, this effort compared the use of 2 action cameras to assess field level, NDVI measurements.



Cameras Used to Determine NDVI Indexing





Summary:

Our work suggests that the IrPro (InfraBlu22) camera generates NDVI images that are not as suitable for precision ag uses, when compared with other sensor systems that we evaluated such as the Canon EOS SL1 NDVI modified camera. However, we found that the GoPro modified camera (InfraBlu22) can be used as an accompanying tool in precision agriculture creating actionable data by the user with appropriate software and ability. With relevant selections and modifications, action cameras can be useful in some agricultural applications.